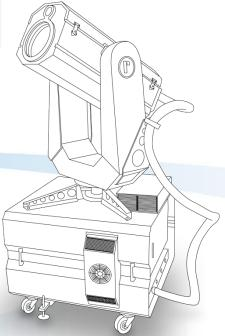


Company Presentation May 2016







Executive Summary

Who Are We?

- Founded in Athens, Greece in 2002
- Manufacturer of backscatter, depolarization and Raman LIDARs
- Systems for atmospheric applications only records aerosols & related by-products
- Company designs systems (including making optical designs), integrates components, maintains systems and creates software
- Also services and integration
- Client base is traditionally researchers, but now also operational and commercial
- More than 50 X installations around the world
- Global coverage: Europe, USA, South America, Africa, India, China, Southeast Asia, etc + global network of distributors
- Certified ISO 9001:2008, conforms to ISO 28902-1:2012 for visual ranging with lidar, conforms to EARLINET requirements

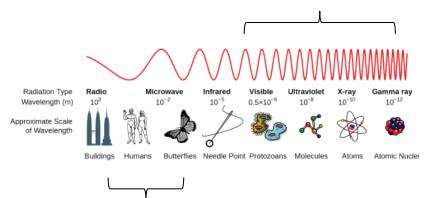






What is a 'LIDAR'?

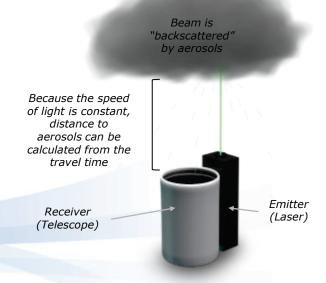
LIDAR - Light Detection And Ranging



RADAR - Radio Detection And Ranging

LIDAR is a Remote Sensing Technique:

- Method of obtaining information about an object or quantity without having the sensor in direct physical-contact with the object.
- This is as opposed to in-situ methods (e.g. typical thermometers).
- For both active and passive remote sensing techniques there is a "medium" which carries the information. For a LIDAR this is light from a laser.





Activity Sectors / Major Applications











Research Institutes (Atmospheric Physics Climatology)

Heavy Industry & Environmental Agencies (Pollution Monitoring)

Meteorological Agencies (Meteorology – Forecasting)

Aviation (Clouds – Visibility)

Military? (Clouds - Visibility)

2002...

2012

2014

2016

2017



For visibility, potentially also...

- Harbours and waterways
- Motorways and roads
- Oil platforms

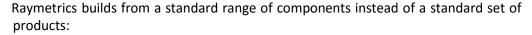


Products

CUSTOMIZED Research Grade Systems

Raymetrics has a background in LIDAR science – still a core market – leading to many options:

- 1. 3D scanning systems (backscatter, depolarization, Raman)
- 2. Vertical systems (backscatter, depolarization, Raman, multi-wavelength)
- 3. Components (telescopes, WSUs, upgrades)
- Custom systems (DIAL, lidar stations)
- 5. Services (mining, leasing for research campaigns, installations)



- 1. Laser options (30, 60, 90mJ per pulse at 355nm)
- 2. Telescope size options (200, 300, 400mm others on request)
- 3. Wavelength options (355p&s, 387, 408, 532p&s, 607, 1064nm)
- 4. Accessory options (climate control, UPS, hatch, rain sensor, GPS, etc)



Large and small vertical systems



3D scanning systems



Custom LIDARs



Telescopes





STANDARDIZED Operational Grade Systems

Option 1: Vertical



LIDAR Type: Raman depolarization LIDAR

Deployment Type: Vertical profiling Model: LR111-D300

Clients: Meteorological Agencies, Environmental Authorities

Applications: Volcanic ash detection, aerosol/pollution

monitoring, PBL studies, remote

humidity (night only)





LIDAR Type: Raman, depol and/or backscatter LIDAR

Deployment Type: 3D scanning
Model: LR111-ESS-D200

Clients: Airports, Aviation Authorities, Meteorological Agencies,

Environmental Authorities

Applications: Remote visibility, air quality/pollution

data, 3D cloud base, fog detection, PBL

studies





Example Applications

Vertical/3D Scanning

- ➤ Volcanic ash positive identification
- Altitude of volcanic ash layers (up to 20km)
- > Remote humidity measurement (night only)
- ➤ Planetary Boundary Layer height
- ➤ Validation of numerical weather forecasting models
- > Remote data for air quality/pollution models
- Aerosol discrimination (dust, man-made pollution, volcanic ash, fire smoke, marine particles)

3D Scanning Required

- ➤ Incoming fog detection
- Remote visibility measurement (Slant Visual Range)
- > Remote / 3D Cloud Base
- PBL mixing layer studies (up and down drafts)
- Remote Pollution and dust tracking






What LIDARs Can Offer — EXAMPLE 1

3D Pollution Tracking

3D scans showing evolution of dust pollution above the Pelambres copper mine in Chile



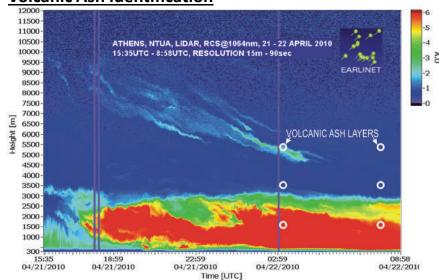


LIDAR in use for dust pollution tracking in a mine in Chile



What LIDARs Can Offer — EXAMPLE 2

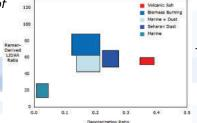
Volcanic Ash Identification



Volcanic ash identified using a Raymetrics LIDAR from the Eyjafjallajokull eruption in 2010 (data courtesy of NTUA)



System installed for Met Office (UK) – part of a network of 11 Raymetrics LIDARs for ash detection



Technique for distinguishing ash using an aerosol LIDAR – depolarization ratio plotted against Raman-derived LIDAR ratio (Adapted from Groß et al, 2012)

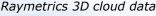


What LIDARs Can Offer — EXAMPLE 3

Remote Visibility / 3D Cloud Base

Raymetrics 3D scanning LIDAR being installed at Heydar Aliyev International Airport in Azerbaijan



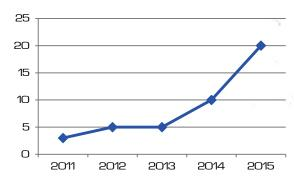






System Locations

Number of Sales Per Year

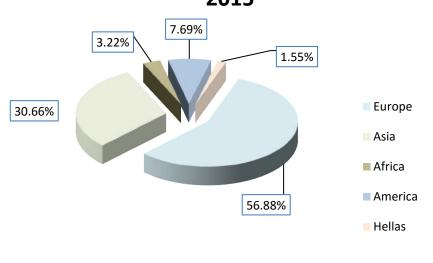


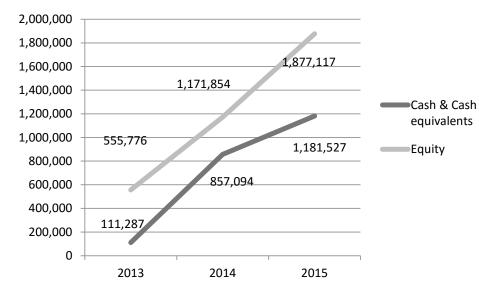






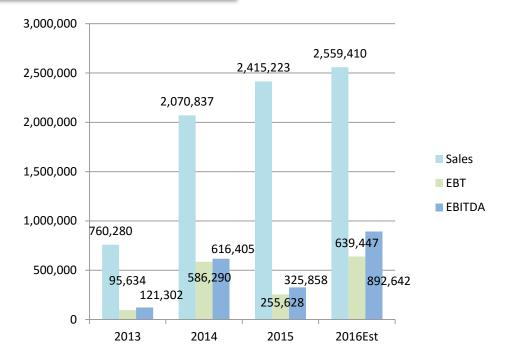
Geographical Sales Analysis 2013- 2015







raymetrics Financial Data



RAYMETRICS SA	2013	2014	2015
ASSETS			
Non Current Assets	90.544	89.851	266.420
Current Assets	1.124.512	1.659.518	2.408.622
Total Assets	1.215.056	1.749.369	2.675.042
EQUITY & LIABILITIES			
Total Equity	555.776	1.171.854	1.877.117
Non - Current Liabilities	6.533	7.140	10.879
Current Liabilities	652.747	570.375	787.046
Total Liabilities	1.215.056	1.749.369	2.675.042



- Aerosol LIDARs were developed in the 1960s LIDAR is an established technique among scientists and the technology is relatively
 mature
- But the capabilities and uses of aerosol LIDARs are only now just being recognized by industry Raymetrics is helping bring it to the marketplace
- Aerosol LIDARs can augment current systems (e.g. providing higher resolution atmospheric data, or providing data for remote air quality studies)
- Aerosol LIDARs can also provide entirely new data which cannot be obtained by other means (e.g. remote visibility, altitudes of volcanic ash layers)
- There are currently very few companies able to build aerosol LIDARs Raymetrics is one of them (and is probably the number one company in the world)
- The company's main scientific advisor is Prof. Alex Papagiannis from the National Technical University of Athens (NTUA), who was in 2015 voted President of ICLAS (International Coordination group for Laser Atmospheric Studies the most important LIDAR organization in the world).
- Raymetrics is at the forefront of new, cutting edge technology with applications from aviation to meteorology to environment





Key Client References

Aviation (2015)



For Heydar Aliyev Airport, Azerbaijan



For Changi Airport, Singapore



Braunschweig airport (testing only)

Meteorology (2014)



Met Office (UK)



German Weather Service



For Italian Environmental Agency



For Centre for Atmospheric Studies and Earthquake Research (CASER)



French Met Service







German Aerospace Centre



European Space Agency

Commercial (2012)





